

LIST OF CONTENTS

Maps	\sim
Map of the Republic of the Philippines	<u> </u>
Map of Region X	4
Map of the Province of Misamis Occidental	- 5
Map of the Municipality of Calamba	6
Location and Climate	J \ 7/
Brief History of Calamba	8
Land Area and Distribution per Barangay	9
Focusing Calamba	10
Political Development	12
Events Worth to Commemorate	14
Basic Information	17
Demography	18
Social Sector	11
Education	20
Health	23
Social Welfare	26
Economic Sector	
Industries/Main Source of Livelihood	27
Agricultural and Forest Support Program	28
Agricultural Production Data	2 <mark>9</mark>
Tourism	30
Pawnshops	35
Banks and Cooperative Banks	36
Infrastructure Sector	U
Roads	37
A Bridges	37
Transportation	38
Communication	39
Power	40
Water	40
Cemeteries in Calamba	41
LGU Projects	42
Environmental Sector	
Solid Waste Facility	45
Garbage Collection	45
Environmental Management	45
Barangay Flood Assessment	46
V Barangay Landslide Assessment	48
Calamba Vulnerability Profile	49
Covid-19 Pandemic Report	
Health	50
Social Welfare	51
V Local Government Unit	52
Financial Summary	53
Local Civil Administration	54
List of Department Heads	66
Vision, Mission and Sectoral Goals	67
Calamba March/People Behind MPDC Office	68
	Page 2



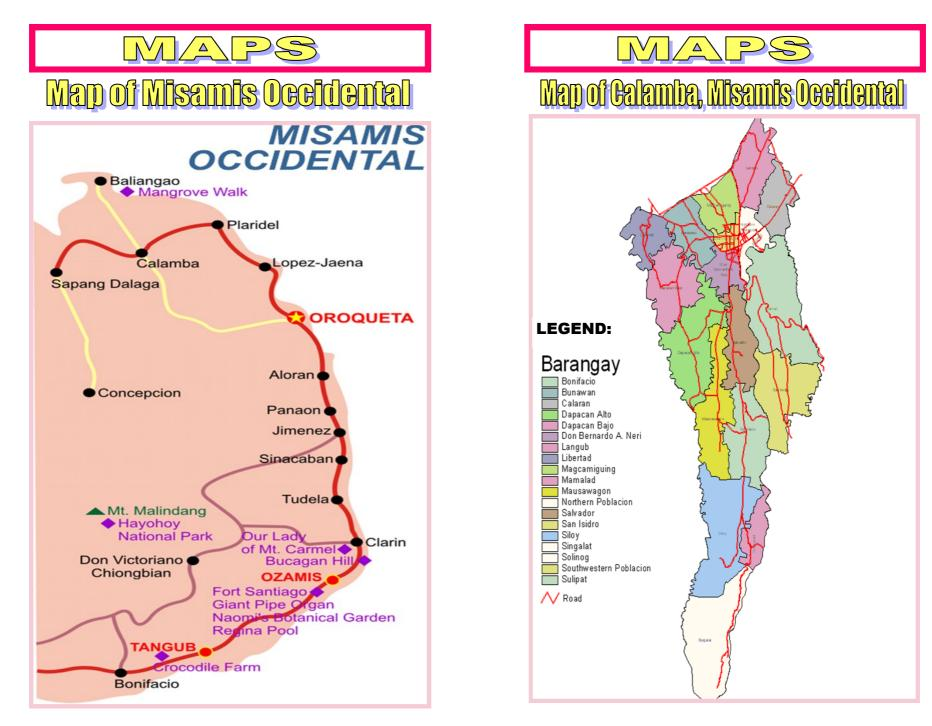
Map of the Republic of the Philippines





Map of Region 10





LOCATION AND CLIMATE

GEOGRAPHICAL LOCATION

The municipality of Calamba is geographically positioned in the Northern part of the Misamis Occidental Province. It has a grid of approximately 8° 31'58" North Latitude and 123°39'03" East Longitude along the National Highway from the cities of Ozamis to Oroquieta to Dipolog of Zamboanga del Norte.

Calamba is situated at the center of five municipalities. From its actual location, municipality of Baliangao is found on the North, municipality of Concepcion on the South, municipality of Plaridel on North East, municipality of Lopez Jaena on the South East and lastly municipality of Sapang Dalaga on the West.

Rainfalls and typhoons are the climatological elements that mainly affect community's any agricultural related productions.

Without pronounced dry and wet season, Calamba's climate belongs to the fourth grade. This type is characterized as moist, with an average rainfall of 2,278.7mm throughout the year. The driest months in the society starts on February to April. The wettest period falls during May to December (eight-month period) where 40% of the total rainfall falls in October to December.

SOIL TYPE

are the two soil types present in the municipality.

"Solinog" was Calamba's original name which was based on a deep bankrill located at the eastern portion of the poblacion where Langaran River flows. After years passed by, the Municipal Council of Plaridel changed its name to **CALAMBA** after the Filipino Patriot's birthplace. Calamba was just a small barrio of the Municipality of Plaridel but because it grew so fast, it was separated from the municipality.

Calamba was declared independent on **February 1**, **1948 under Executive Order No. 85 series of 1947** by the late President of the Philippines, His Excellency Manuel A. Roxas. After a year, it was inaugurated into a municipality on **February 14, 1948**.

During the earliest times, the **"Subanos"** were the local individuals of the Municipality of Calamba.



Municipal Employees at Old Calamba Municipal Hall (1982)



Night Shot of New Calamba Municipal Hall



Subanen Children of Brgy. Mamalad, Calamba

They had practice of clearing certain areas one after the other. Those cleared areas were later abandoned and easily replaced by new

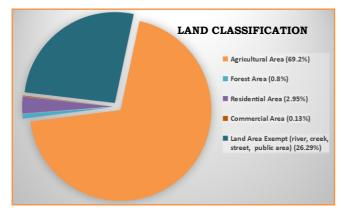
settlers coming from Visayas and some other parts of Mindanao.

LAND AREA AND DISTIRBUTION PER BARANGAY

Name of Barangay	Land Area (sq. Km.)	Name of Barangay	Land Area (sq. Km.)		
Southwester Poblacion	1.6823660	Dapacan Bajo	7.0543558		
Solinog	3.3371326	Mamalad	4.8814648		
Northern Poblacion	1.5567510	Mauswagon	7.6703468		
Don Bernardo A. Neri	2.50773940	Libertad	5.0484558		
Bunawan	5.1692408	Sulipat	11.7268938		
Calaran	5.6714828	San Isidro	8.0281018		
Magcamiguing	3.39570440	Singalat	7.5652678		
Langub	4.1006910	Siloy	11.3806068		
Bonifacio	6.9388408	Salvador	5.9560808		
Dapacan Alto	0.3117678				
TOTAL LAND AREA OF CALAMBA = 112.544290 SQ. KM.					

LAND AREA

Land Area	Area	Percentage
Agricultural Area	7,785.2309	69.20 %
Forest Area	84.000	0.80 %
Residential Area	331.6379	2.95 %
Commercial Area	14.4312	0.13 %
Land Area Exempt (river, creek, street, public area)	3,029.1290	26.29 %



LAND CLASSIFICATION

FOCUSING CALAMBA



GAMP'YA PAGDATANG! This

are the words you can first notice upon

arrival in our municipal hall. They are in Subanen dialect which mean **"Maayong Pag-abot"**.

The municipality is headed by our passionate Mayor Engr. Ezel T. Villanueva together with her Sangguniang Bayan Members headed by Hon. Vice Mayor Antonio N. Lawas, Sr., active head of offices and staff.

Calamba is the strategic point of trade and commerce of the five municiplaities namely: Plaridel, Lopez Jaena, Baliangao, Sapang Dalaga and Concepcion. The municipality has much to offer to our beloved Calambahanons and neighboring community people. Being one of the fast growing municipalities in Misamis Occidental, Calamba has well-developed facilities and services for communication, transportation, power resources and infrastructures.

Some of Calamba's major projects are its municipal hall and gymnasium. The energy efficient municipal hall building is being enjoyed not just by the LGU employees but also by the Calambahanons. Local and some provincial events and gatherings are held in its atrium. Gymnasium is now on its last stage of cons truction.



FOCUSING CALAMBA



Calamba is working now on its new Calamba Memorial Park of Life, a cemetery located in Brgy. DBAN. This is to give the departed ones more space to rest since almost cemeteries in the municipality are congested.

Talking about foods, Calambahanons are in. Restaurants and coffee shops are born nowadays offering mouthwatering recipes. Every Sundays, Calamba offer fresh seafoods from neighboring municipalities. Also, online selling is a trend. Many individuals are offering their foods and products online and deliver it in front of your doorsteps.

As one of the province's main agricultural area and has a continuous increase of farm production, Calamba, can supply the province's domestic needs. As recorded, it has an abundant supply of coconut. Root crops, vegetables and other production are not limited in a backyard scale giving priority response to the economic condition of farmers.

As Calamba's population increases, number of buildings, establishments and households increase. This is a proof that Calamba is now on its way to becoming a more renowned municipality when it comes to different aspects and sectors in the province of Misamis Occidental.



POLITICAL DEVELOPMENT

The Municipality of Calamba, Misamis Occidental was created on February 1, 1948 and was inaugurated on February 14, 1948, the following was then elected:

Hon. Irenio Clapano	Mun. Mayor	1948-1949
Hon. Angelo Neri	Mun. Mayor	1949-1953
Hon. Patricio L. Atay	Mun. Mayor	1953-1957
Hon. Gustavo Neri	Mun. Mayor	1957-1965
Hon. Lorenzo de Guzman	Mun. Mayor	1965-1973
Hon. Pedro B. Lorejo	Mun. Mayor	1973-1986
Hon. Porferio C. Branzuela, Jr.	Mun. Mayor	1986-1988
Engr. Luisito B. Villanueva, Jr.	Mun. Mayor	1989-1995
Atty. Inocencio Pagalaran, Jr.	Mun. Mayor	1995-2004
Hon. Luisito B. Villanueva, Jr. MNS	A Mun. Mayor	2005-2013
Engr. Ezel T. Villanueva	Mun. Mayor 201	13-PRESENT

2018 NEW SET OF ELECTED OFFICIALS





HON. ANTONIO N. LAWAS, SR. Municipal Vice Mayor

POLITICAL DEVELOPMENT



HON. JESUS C. ENERIO Sangguniang Bayan Member



HON. REZIE C. LEONARDO Sangguniang Bayan Member



HON. DENNIS M. BUNAO Sangguniang Bayan Member



HON. JOSEPH C. MALAYAO Sangguniang Bayan Member



HON. KEN ALLEN B. LAWAS Federated ABC President



HON. LUCIANO O. DUMANHOG IP's Representative





HON. CARIDAD C. LANSANG Sangguniang Bayan Member



HON. RODRIGO T. GARCIA Sangguniang Bayan Member



HON. CHERRY F. MAGSAYO Sangguniang Bayan Member



HON. MA. PRINCESS ANGEL C. CANDA Federated SK Chairman



Page 13

EVENTS WORTH TO COMMEMORATE

Calamba's barangay, Southwestern Poblacion, celebrates <u>SINULOG FESTIVAL</u> annually (every second week of the month of January) in honor of **Senior Santo Niño**. During this momentous event, barangay officials together with parishioners, devotees, participants, guests and neighboring localities join forces in honoring the Patron Saint. Individuals wear varicolored attires and with them are small statues of the Saint while dancing to the beat of instruments.



Calambahanons celebrate the Araw ng Calamba every 14th of February. In connection, an annual festival is being held called <u>MENAJAK FESTIVAL</u>. The word **Menajak** is a Subanen word that means **LOVE**. The festival features various presentations including streets and ritual dances showing the culture and tradition of the Subanen Tribes in the municipality. Dances are participated by college and highschool students of Calamba where they wear colorful costumes and dance to the rhythm of the Agong and drums. Also, the main highlight of this event is the search for **Menajak Festival Queen**.

EVENTS WORTH TO COMMEMORATE



Furthermore, during the 1st half of February, other activities are done everyday. This activities are Employees Night, Educator's Night and Drum Corp Exhibition, Mob Dance, Hip-hop Dance and Singing Competition of elementary, high school and college students in the community.



EVENTS WORTH TO COMMEMORATE

FEAST OF PATRON SAINT ISIDORE is an an-

nual celebration held every 15th day of May. Calambahanons give honor and devotion to our Patron Saint Isidore for blessing the locals a good harvest of crops and animals. During this time, schools are having their homecoming activities, individuals from afar are coming home to visit their family, relatives and friends. As May 15 approaches, activities are conducted during night to bring more color to the celebration. The most awaited event during the whole celebration is the search for **Ms. Calamba Tourism**, a beauty competition with a cause. This is carried out to show the youth's power and involvement in the society by promoting Calamba's best tourist attractions.



BASIC INFORMATION

LGU Type LGU Classification Total Number of Barangays Total Number of Purok Municipal Type Total Land Area 2015 Population Annual Growth Rate 2020 Projected Population Number of Households Population Density Per Capita Income, 2019 Average Household Size

- Municipality
- 4th Class Municipality
- 19 Barangays
- 84 Puroks
- Landlocked
- 11, 254 Hectares
- 21, 676
- 1.0179
- 25, 083
- 5,016
- 193 persons/sq. kms.
- P3, 953.64/person

1. Earthquake / Ground-shaking

3. Rain-induced Landslide

- 5

HAZARDS

Flood

2.

ECOSYSTEMS

- 1. Agriculture
- 2. Forest
- 3. Freshwater
- 4. Urban

ECONOMIC ACTIVITY

(arranged according to the MOST to LEAST dominant in the community)

- 1. Agriculture
- 2. Commercial and Service Centers
- 3. Industrial
- 4. Mining and Quarrying
- 5. Tourism

LGU-MANAGED FACILITIES

- 1 Health Center
- **2** Park
- 25 Pre-school
- **1** Socio-cultural Center
- 1 Sports Facility

HOUSING AND BASIC UTILITIES

100% of the community have access to electricity.
97% - Households have electricity.
64% - Households with access to piped in water (Level III).
100% of the community

have access to sanitary toilets.

97% - Households having proper sanitary toilets.

196 Households –Informal Settlers



HISTORICAL GROWTH OF POPULATION AND GROWTH RATE (1948-2015)

CENSAL YEAR	POPULA- TION	INCREASE OR DECREASE	AVERAGE ANNUAL GROWTH RATE
1948, Oct. 1	8,332		
1960, Feb.15	10,689	2,357	1.021
1970, May 6	12,482	1,793	1.016
1975, May 1	13,645	1,163	1.018
1980, May 1	14,729	1,084	1.015
1990, May 1	15,111	384	1.003
1995, Sept. 1	15,686	575	1.0075
2000, May 1	17,562	1,876	1.023
2007, August 1	19,597	2,035	1.016
2010, May	21,005	1,408	1.0179
2015, May	21, 676	671	

RELIGION

1.	Roman Catholic	- 50%
2.	Philippine Independent Church	- 20%

- **3.** UCCP/Evangelical **10%**
- 4. Other Religion

PERSONNEL COMPLEMENT

- 13-Elective Officials
- **14**-Permanent Appointive Officials
- 93-Permanent Employees
- 99-Job order

133-Barangay Health Workers

1-Doctor

13-Fire Officers

6-Midwives

12-Nurses

28-Police Officers

DIALECTS

- 20%

- 1. Cebuano
- Visayan
 Subanen
- 4. English
- 5. Tagalog
- J. Tagalog

MAJOR RIVERS

- Langaran River
 Bunawan River
- 3. Diovo River



POPULATION PROJECTION BY BARANGAY

BARANGAY	2019	2020	2021	2022	2023	2024	2025
MUNICIPAL	24642	25083	25532	25989	26454	26927	27409
	URBA	N/URBA	NIZING E	BARANGA	YS		
BUNAWAN	1579	1607	1636	1665	1695	1726	1756
CALARAN	1280	1303	1326	1350	1374	1399	1424
DON BERNARDO A. NERI	4053	4126	4200	4275	4351	4429	4508
MAGCAMIGUING	1209	1231	1253	1276	1298	1322	1345
NORTHERN POBLACION	1377	1402	1427	1453	1479	1505	1532
SOLINOG	2541	2586	2633	2680	2728	2777	2826
SOUTHWESTERN POB.	3499	3562	3626	3691	3757	3824	3893
	7	RURAL	BARANO	AYS	7	T	7
BONIFACIO	861	876	892	908	924	941	958
DAPACAN ALTO	1179	1200	1222	1243	1266	1288	1311
DAPACAN BAJO	709	721	734	747	761	774	788
LANGUB	1686	1716	1747	1778	1810	1842	1875
LIBERTAD	405	412	419	427	434	442	450
MAMALAD	551	561	571	582	592	603	613
MAUSWAGON	666	678	690	703	715	728	741
SALVADOR	609	620	631	642	654	665	677
SAN ISIDRO	517	527	536	546	555	565	575
SILOY	721	734	748	761	775	788	803
SINGALAT	273	278	283	288	293	299	304
SULIPAT	924	941	958	975	992	1010	1028

Source: Projected Population based on 1.0179 Growth Rate (2000 to 2010 CENSUS)

PROJECTED URBAN/URBANIZING AND RURAL POPULATION DENSITY

BARAN-	POPU- LATION	LAND AREA	DENSI- TY	POPU- LATION	DENSI- TY	POPU- LATION	DENSI- TY
GAY	2015	(SQ.KM.)	(Person / Sq.km.)	2020	(Person / Sq.km.)	2025	(Person / Sq.km.)
7 Urban & Urbanizing	14475	23.88	606	15,817	662	17,285	724
11 Rural	8478	88.66	96	9266	105	10,124	114
Entire Municipa- lity	22953	112.54	204	25,053	223	27,409	244

Source: NSO, 2010 Census of Population and Housing Note: Projected Population based on 1.0179 Growth Rate

SOCIAL SECTOR

EDUCATION



17 Public Elementary Schools -

situated in each barangay except in poblacions. Calamba Central School and Southwestern Poblacion Elementary School cater poblacion barangay school children.

<u>3 Privately Owned Elementary Grade Schools:</u>

- 1. Philippine Independent Christian School
- 2. Liberation Institute
- 3. Sacred Heart College Grade School Department

<u>1 Public High School:</u>

1. Calamba National ComprEhensive Highschool

2 Private High Schools:

- 1. Liberation Institute
- 2. Sacred Heart High School





1 College School:

1. Sacred Heart College

<u>1 Vocational School:</u>

1. College of Communication, Information and Technology



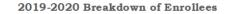


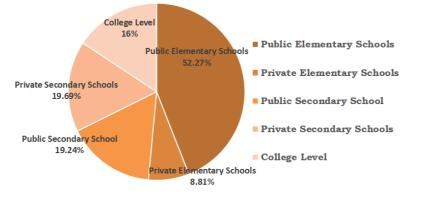
EDUCATION

Number of Enrollees for School Year 2019-2020 Elementary, Secondary and College Levels

	No. Of Enrollees					
Type/Level	Male	Fe- male	Total	Percen- tage Break- down %		
Public Elementary Schools	1547	1498	3045	44.05		
Private Elementary Schools	263	250	513	7.42		
Public Secondary School	510	611	1121	16.22		
Private Secondary Schools	585	562	1147	16.59		
College Level	721	365	1086	15.71		
TOTAL	2905	2921	6912	100.00		

Source: DepEd Calamba



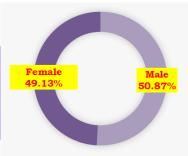


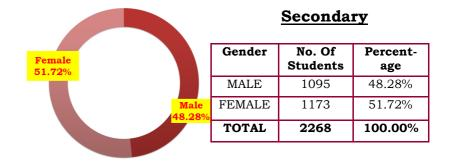


EDUCATION

Students' Gender by Level Percentages

<u>Elementary</u>							
Gender	No. Of Students	Per- centage					
MALE	1810	50.87					
FEMALE	1748	49.13					
TOTAL	TOTAL 3558 100.00						





College			
Gender	No. Of Students	Percent- age	Female 33.61%
MALE	721	66.39%	
FEMALE	365	33.61%	
TOTAL	1086	100.00%	

Male 66.39%

SOCIAL SECTOR

HEALTH

Numbers (HEALTH PERSONNEL)	Rural Health Unit	Calamba District Hospital	Private Practition- ers
No. of Doctors	1	12	6
No. of Nurses	1	38	0
No. of Nurses Attendant	0	26	0
No. of Dentists	1	1	2
No. of Midwives	5	5	0
No. of Med-Tech	1	4	3

The Rural Health Unit is manned by the following personnel who work Five (5) days a week or 40 hours/week:

- 1 Rural Health Physician
- **5** Regular- Midwives
- **1** Sanitary Inspector
- **1** Dental Doctor (Devolved
- Provincial Personnel)
- 1 Dental Aide
- **1** Medical Technologist
- **1** Midwife RNHEALS-DOH
- 10 Nurses (RNHEALS)

2 - Utility Workers (Job

- Orders) 1 - Driver (Job Order)
- **1** Main Barangay Health Station
- **3** Barangay Health Stations

Health

Facilities

No. of Hospital

No. Medical

No. of Diag-

nostic Centers

No. of Ambu-

No. of Health

Centers

Clinics

lance

Pub-

lic

1

1

0

2

4

Pri-

vate

0

0

1

2

0

- 14 Barangay Health Center
- **128** Barangay Health Workers (BHW)
- 20 Barangay Nutrition Scholars (BNS)

PROGRAMS IMPLEMENTED

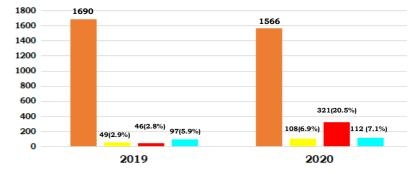
- Family Planning
- Maternal and Child Care
- Garantisadong Pambata
- Nutrition Program
- Oral Health Care

- Infectious Disease Prevention and Control
- Non Communicable Disease Prevention and Control
- Environmental Program



HEALTH

HEALTH AND NUTRITION



Total No. of Children Underweight or Severely Underweight

PREGNANT (2019)	513
DELIVERIES (2019)	508
FULLY IMMUNIZED CHILDREN (2019)	560

AWARDS RECEIVED

- Most Outstanding Health Facility in Region 10 (4th –5th Class Municipality)
- First Zero Open Defecation Certified Municipality in Misamis Occidental and Region 10
- 3 Year Smoke Free Awardee and Hall of Fame Red Orchid Award
- First Botika ng Bayan in Misamis Occidental and 2nd in Region 10







RHU CALAMBA



RHU CALAMBA CONDUCTING COVID-19 SWAB AND RAPID TESTS



TURN OVER OF NUTRITIONAL SUPPORT FROM THE PROVINCE OF MIS.OCC. AND ALLOCATED MEDICINES AND VITA-MINS FROM BOTIKA NG BAYAN AT BRGY. SINGALAT



RHU-CALAMBA BOTIKA NG BAYAN COMMODITIES



SANITIZING THE CLASSROOMS AND HALLWAYS OF CNCHS



NUTRITION MONTH CUL-MINATION, JULY 2020

4-DAY BARANGAY TO BARANGAY NUTRIPACK DISTRIBUTION



CEREMONIAL DISTIRBUTION OF NUTRITIONAL SUPPORT



SOCIAL WELFARE



24-Daycare Centers established in 19 barangays with 786 enrolled children.



1-National Child Development Center (NCDC) with 37 students and 1 worker.



343-Individuals are members of the Person With Disability (PWD) Organization.





NTAWID PAMILYANG PILIPINO PROGRAM

7,211- Individuals or 1,307 households/families are Pantawid Pamilyang Pilipino Program (4Ps) beneficiaries.

2,182-Old ages are members of the Fede-

2,067-Senior Citizens are receiving social

rated Senior Citizens of Calamba with

OSCA ID Cards.



532- members of KALIPI Organization.





173 -Members of Out-of-School Youth.

175-Members of Solo Parent.

Source: Municipal Social Welfare and Development Office



Source: Rural Health Unit

Page 25

INDUSTRIES AND MANUFACTURING BUSINESS

In the Northern part of the province of Misamis Occidental, Calamba is considered as the center of trade and commerce.

According to Treasurer's Office, as per records in 2019, there are **859** registered business establishments in the municipality. Some of them are lending institutions, pawnshops, cooperatives, gasoline stations, drug stores



other merchandising establishments.

In the municipality, micro-industries are present in the poblacion barangays. Solar driers, rice and corn mills, machine and welding shops, tailoring shops, furniture wood craving shops auto repair shops, hollow blocks making, bang-saw stations are some of them.

MAIN SOURCE OF LIVELIHOOD



A. AGRICULTURE

1.Crops

Calamba's land area is 11,254.429 hectares. It's total agricultural land area is 7,966.0 hectares and is 70.78% of the overall total area. Coconut, rice, corn and high value commercial crops such as fruit trees, vegetables, industrial crops and root crops are the existing major crops in the community.



2.Livestock and Poultry

Livestock and poultry (carabao, cattle, horses, goat, duck and chicken) mostly belong to backyard classification. Swine in Calamba levelled up to commercial production classification since there is a total of seven (7) piggery sites within the locality.

3. Fisheries and Aquaculture

As landlocked municipality, inland fishery has minimal area of production on fresh water tilapia for home consumption and local market only. It has an approximated volume of production of 16,000 kgs more or less.

B. FORESTRY

Barangay Siloy, Mamalad, Singalat, San Isidro and Libertad are the leading barangays when it comes to timber production having a total land area land area of 1,430.56 hectares. The municipality has a total of 79.67 hectares as NIPAS area within the buffer zone barangays.

• Assessment on the existing situation of the forest production sector:

Areas of timber production plantations are also existed along the watersheds areas and the riverbanks of Langaran and Dioyo rivers. Plantation timber production trees include mahogany, gmelina, falcate other forest trees and the like.

• Existing economic activities of production forest:

The existing economic activities within the production forest include farming and agri-related activities, forest and agro-forest plantations, inland fishpond farming, livestock and poultry production and eco-tourism.

AGRICULTURAL AND FOREST

SUPPORT PROGRAM AND TECHNICAL ASSISTANCE

There are existing agricultural programs and projects extended to farmers which include seeds and seedlings distribution, post-harvest facilities, organic fertilizer production, livestock dispersal, irrigation facilities, and farm to market roads from the Department of Agriculture and coconut fertilization under the Philippine Coconut Authority. The Locality is extending agricultural production technology assistance and cash counterpart to the said projects.

AGRICULTURAL PRODUCTION DATA (2018 AND 2019))

MAJOR CROPS

AGRI COMMOD-	AREA PLANTED (Hectares)		AVERAGE ANNUAL PRODUCTION (MT)	
ITIES	2018	2019	2018	2019
Coconut	6,228.18	6,290.46	11,210.72	11,332.83
Corn	150	100	1,039.50	693
Rice	145	1,533	1,406.86	158
Cacao	5	б	1.25	1.5
Banana	38.4	40	1,152	1,200
Lanzones	75	85	187.50	212.5
Durian	5.1	5.5	102	110
Mango- steen	34	43	170	215

LIVESTOCK AND POULTRY PRODUCTION

KIND OF LIVE- STOCK/	POPULATION (Head)		DUC	MEAT PRO- CTION MT)
POULTRY	2018	2019	2018	2019
Cattle	3,854	3,835	1,075	1,150
Swine	8,254	9,079	825	908
Carabao	2,730	3,003	1,092	1,201
Goat	3,835	4,027	115	121
Poultry	61,959	68,155	62	68

Source: Municipal Agriculture Office

ECONOMIC SECTOR

TOURISM

One of nature's gifts that the Calamba received is a waterfalls located in Barangay San Isidro, 8.4 kilometers away from the heart of the municipality. Reached through hiking from the access road with a 360 steps going down to the bottom of the falls. It has a unique and concealed beauty with a crystal clear water that glitters like bits of diamonds as it falls from the above offering a bounty of enjoyment and excitement. The flowing water gives cool feelings that refreshes the mind.



SAN ISIDRO WATERFALLS

LUMBAYAO CENTURY OLD TREE



reflections.

Aside from the waterfalls, a Lumbayao Century Old Tree is also found in the same barangay, San Isidro. This tree grows into an incredible size and stands with its strong and magnificent look throughout the years. With its extended branches and green healthy leaves, passersby are shaded. For the barangay folks, Lumbayao tree is historical and legendary. In connection, the local government of Calamba together with the DENR, protect and preserve the tree.

SILOY MAN MADE LAKE

This man made lake is located at barangay Siloy of this municipality. It is 10.5 kilometers away from the municipal proper. Its beauty, majesty and simplicity turn tourists inside out and love the place even more. The destination offers pedal boating, fishing and kayaking to the guests as well as cottages for picnics and relaxation. Also, this place id best suited for personal and spiritual

TOURISM

SILOY HIGHLAND PARK



Also, found in this barangay is a Highland Park. It is potential for eco-tourism development. As of the moment, the local government is still planning on how to develop it more. If you're the type of traveler who loves doing adventures and mountain climbing, then this place is perfect for you.

Bulawis Swimming pool is located at Bunawan, Calamba. In here, 3 pools are available that suit depending on age. They also offer rooms to guests who want to spend the whole night in the resort.

FIL CLAIRE



Babalajan Mek Salabuk is located in barangay Mamalad of this municipality and is 11 km away from the town proper. It shows how subanen village looks like. It will help bring us back to the past living condition of the subanen people and be oriented to its culture.



BULAWIS SWIMMING POOL

Also located at barangay Bunawan is a new swimming pool resort where guests of all ages can really enjoy and relax. Cottages are available for all types of occasions.

BABALAJAN MEK SALABUK



ECONOMIC SECTOR

TOURISM

Located along the National Highway of barangay Calaran. This destination offers you a relaxing place surrounded by tilapia fish pond. In here, guests are able to experience their mouth-watering specialty, tilapia in different menus.



JCON FARM

TRAVELLER'S INN IN CALAMBA



ROBERT'S TRAVELLERS INN



SA BAI BED AND BREAKFAST



SOUTHWEST PENSION HOUSE

PARKWAY INN

KATELEEN'S



APARTELLE

Note: During this time of pandemic, South West Pension House serves as one of the municipality's quarantine facility.

TOURISM

RESTAURANTS/DINERS IN CALAMBA

















PLATO MISTO

MAMA A'S **ROADHOUSE CAFE**









EL







CHICKEN ATI-ATIHAN, CALAMBA BRANCH

> CALAMBA FOOD COURT

> > Page 33

ECONOMIC SECTOR

TOURISM

CALAMBA'S MOST VISITED BUSINESS ESTABLISHMENTS

NEW FAMILY TRADERS





KnJ GENERAL MERCHANDISE (2 BRANCHES)



D'DALES SHOPPING CENTER



JnJ SALES CENTER



JIAYING GROCERY STORE

GASOLINE STATIONS IN CALAMBA



PETRON GASOLINE STATION (4 STATIONS)



CALTEX GASOLINE STATION

PAWNSHOPS



PALAWAN PAWNSHOP (3 Branches)



CEBUANA LHUILLIER



WESTERN UNION



RD PAWNSHOP



M-LHUILLIER (3 Branches)



H-LHUILLIER PAWNSHOP

ECONOMIC SECTOR

BANKS AND COOPERATIVE BANKS



LANDBANK OF THE PHILIPPINES



FIRST CONSOLIDATED BANK



AURORA INTEGRATED MULTI-PURPOSE COOPERATIVE





1ST VALLEY BANK



PAGLAUM MULTI-PURPOSE COOPERATIVE



LORENZO TAN MULTI-PURPOSE COOPERATIVE



KATIPUNAN BANK

GATA-DAKU MULTI-PURPOSE COOPERATIVE

Page 36

INFRASTRUCTURE SECTOR

ROADS

PERCENTAGE DISTRIBUTION OF ROADS BY CLASSIFICATION (2019)

	(2019)	
Classification	Length (km.)	Percentage Distri- bution
National Road	19.19	12.03
Provincial Road	19.486	12.22
Municipal Road	17.479	10.96
Barangay Road	103.315	64.79
TOTAL	159.470	100.00

EXISTING ROADS BY TYPE AND CLASSIFICATION (2019)

Classification	Length (km.)			
	Earth	Gravel	Asphalt	Concrete
National Road			12.367	6.6824
Provincial Road	0	10.418	0	9.068
Municipal Road	1.513	2.661	1.215	12.600
Barangay Road	63.693	30.375	.070	9.177
TOTAL	65.208	43.454	13.652	37.5274

BRIDCES

INVENTORY OF BRIDGES BY LOCATION, TYPE, CAPACITY AND CONDITION (2019)

Bridge Name	Loca- tion	Туре	Road Capac- ity	Total Length (km.)	Physical Condi- tion
		National R	oad		
Solinog Bridge	Solinog	Concrete	20 ton	12.2	Good
Napisik Bridge	Sulipat	Steel	20 ton	58.7	Good
Sulipat Dako	Sulipat	Steel	20 ton	27.7	Good
Sulipat Diot	Sulipat	Steel	20 ton	24.8	Good
Sulipat Creek-1	Sulipat	Concrete	20 ton	23.4	Good
Berago Bridge (old)	Buna- wan	Concrete	20 ton	25.2	Good
Berago Bridge (new)	Buna- wan	Concrete	20 ton	25.2	Good

INFRASTRUCTURE SECTOR

INVENTORY OF BRIDGES BY LOCATION, TYPE, CAPACITY AND CONDITION (2019) continuation...

Bridge Name	Location	Туре	Road Capac- ity	Total Length (km.)	Physi- cal Condi- tion
	Pro	vincial Ro	oad		
Submarine/ Spillway Bridge	Libertad	Con- crete	10 ton	30	Good
Submarine/ Spillway Bridge	Bunawan	Con- crete	10 ton	6	Good
Submarine/ Spillway Bridge	Dapacan Bajo	Con- crete	10 ton	20	Good
Submarine/ Spillway Bridge	Dapacan Alto	Con- crete	10 ton	6	Good
Submarine/ Spillway Bridge	Salvador	Con- crete	10 ton	10	Good
	Ba	rangay Ro	ad		-
Spillway Bridge	Bonifacio	Con- crete	10 ton	12	Good
Spillway Bridge	Bunawan	Con- crete		6	Good
Hanging Foot- bridge	Solinog- Sulipat			60	Good
Hanging Foot- bridge	Calaran- Sitio Su- lipat				Not Good
Hanging Foot- bridge	Libertad			30	Good

TRANSPORTATION

TYPES OF VEHICLES	TRANSPORTATION SYSTEM
BUSES Rural Transit Super 5	Buses from Dipolog City passing through the municipality of Calamba then Oroquieta City, Ozamis City then to Cagayan de Oro City and Vice Versa.
VANS Pak Express Eagle Express	From Calamba then to Oroquieta City to Ozamis City and Vice Versa.
MOTORCABS	That traverses in the nearby municipalities of Baliangao, Plaridel and Sapang Dalaga. It is also available within the town proper.
Motor-single or com- monly called HABAL- HABAL	Commonly used in the hinter barangays.

INFRASTRUCTURE SECTOR

COMMUNICATION

LANDLINE PHONES AND CELLPHONES

FRANCHISE	LOCATION OF FIRMS	FACILITIES &
HOLDERS		CAPACITIES
TELEPHONE 1. CRUZTELCO	>The office address in Calamba is in South- western Poblacion >The main office is in Dipolog City.	>Local/ International Analogue/ Digital/ Phone card >Public Calling Office
CELL SITES 1. Smart	>Cell site location in Calamba is in Northern Poblacion >Main Office is in Ma- nila	>Cell phone relay station
2. Globe	>Cell site location in Calamba is in Northern Poblacion >Main Office is in Manila	>Cell phone relay station
3. Sun Cellular	>Cell site location in Calamba is in Northern Poblacion >Main Office is in Manila	>Cellphone relay station
RELAY STATIONS 1. PHILTEL 2. LIBERTY	>Main Office is in Manila >Main Office is in Manila	>Relay Station >Relay Station

TYPE OF CHANNELS	PROGRAMS/OWNERS	
1. Channel 2	· ABS-CBN	-
2. Channel 4	· Cartoon Network	T
3. Channel 5	· CNN	E
4. Channel 5	· RPN 9	L
5. Channel 6	· HBO	E
6. Channel 7	· GMA	v
7. Channel 8	 National Geographic 	v
8. Channel 9	· MTV	I
9. Channel 10	· Cable Operated	S
10. Channel 11	 Star Sports 	т
11. Channel 12	· Cable Operated	Ō
12. Channel 13	· IBC	Ŭ
13. Channel 14	· V Channel	N
14. Channel 15	· CNBC	
15. Channel 16	· Chinese TV	

INFRASTRUCTURE SECTOR

RADIO

RADIO STATIONS	POINT OF ORIGIN
1. DXFL 2. DXRM 3. DYHP 4. DYRB 5. DYLA 6. DYCB 7. DYRF 8. DZMM 9. DYSR 10. DXDD 11. DXSY 12. DXKO 13. DXMM-FM	 Dipolog City Dipolog City Cebu City Cebu City Cebu City Cebu City Cebu City Cebu City Manila Dumaguete City Ozamis City Ozamis City Cagayan de Oro City Calamba,Mis. Occ.



POSTAL SERVICES

The Philippine Postal Corporation Office is located at the ground floor area of the Municipal Building of Calamba. It is one of the common and old means of communication.


POWER

100% of the barangays of the municipality of Calamba are energized by the Misamis Occidental Electric Cooperative Inc.-I (MOELCI-I). Still, there are minimal number of households using kerosene as their source of light.



Page 40

WATER



Source: Municipal Engineer's Office

Calamba's current water supply situations have significantly improved over the years. 8 out of 19 barangays are covered with the LGU-Calamba Water System (LGU-CWS) Level III. These barangays are:

Bunawan
 Calaran
 Langub
 Magcamiguing

6. Northern Poblacion
 7. Solinog
 8. Southwestern Poblacion

5. Don Bernardo A. Neri

INFRASTRUCTURE SECTOR

Thus, $\mathbf{64\%}$ of the households in the municipality are in Level III.

The remaining 11 barangays are operated by owned Rural Water System. Others also derived their water supply from the undeveloped springs, deep wells, dug wells, shallow wells and others. In Calamba, **17%** of the total number of households are in **Level - II** and **20%** are in **Level - I**.

LGU Calamba Water System Performance Report As of October 2020

Number of Water Consumers
Water Production Average
per Month (cu.m.)
Water Consumption Average
per Month (cu.m.)
Water Collection Average
per Month
Water Sales Ave. per Month
Non-Revenue Water (NRW)
Collection Performance

- = 3, 736 = 85, 000 cu.m.
- = 48, 900 cu.m.
- = P1, 290,000.00
- = P1, 495, 000.00 = 42% = 86%

(DUE TO COVID-19)

Source: LGU Water System Office

Cemeteries In Calamba

1. Roman Catholic (RC) Cemetery

It is a public cemetery located at barangay Langub of the municipality. 2.Iglesia Filipina Independiente (IFI)

Cemetery

It is a public cemetmery located at Northern Poblacion.

3. **United Church of Christ in the Philippines (UCCP) Cemetery** It is a public cemetery located at Calaran, Calamba.

4. Municipal Cemetry

A cemetery owned by the municipality and is located at the national highway of Langub, Calamba.

5. Veteran's Memorial Cemetery

It is a cemetery intended only for the municipality's veterans located at barangay Langub.

6. Engoc Cemetery

It is a private cemetery located at Sitio Burgos of barangay Sulipat.

7. Mamalad Private Cemetery

Private cemetery located at barangay Mamalad of the municipality.

8. Calamba Memorial Park of Life

An ongoing municipal project located at Don Bernardo A. Neri of Calamba. Page 41

LGU PROJECTS



Concreting of Siloy Upper Dioyo Concepcion Road (2014)



Concreting of Bunawan Magcamiguing Magsaysay Road (2014)



Construction of Calamba Municipal Building (2017)



Construction of Sulipat to San Isidro Farm to Market Road (2018)



Construction of Calamba Water System Level II and III (2018)



Page 42

LGU PROJECTS





Ongoing Construction of Calamba Public Memorial Garden and Cemetery (2019)

Ongoing Construction of Multi-Purpose Building (2019)







Construction of Residual Containment Area (2019)



Improvement of Vegetable Stalls (2020)



Concreting of Rebosura Street, Brgy. Northern Poblacion (2020)

LGU PROJECTS

Construction of Slope Protection at Mamalad (2020)





Concreting of Andres Intong St. and the Road Leading to New Calamba District Jail (2020)

Construction of Municipal Compound Perimeter Road and Installation of Slope Protection and Road Canal (2020)



Concreting of Local Access Road, Brgy. Calaran (2020)

00



Concreting of Core Local Road in Bunawan Crossing Dapacan Bajo



Concreting of Siloy to Mamalad Road (2020)

ENVIRONMENTAL SECTOR

SOLID WASTE FACILITY

Aiming to implement the **Ecological Solid Waste Management, pursuant to Republic Act No. 9003**. A **Waste Characteristic Survey (WACS)** conducted by the WACS Team to determine the volume of garbage generated daily.

Barangays Involved:

- Southwestern Poblacion
 Northern Poblacion
 Don Bernardo A. Neri
- Solinog
 Langub
 Magcamiguing

2 - Casual Employees

6 - Regular Employees

2 - Job Orders

The garbage collected from the mentioned barangays are brought to **Residual Containment Area (RCA)**. For the remaining 13 barangays, **Barangay Solid Waste Manaagement Committee** should lead the waste segregation by having a **Barangay Material Recovery Facility**.

GARBAGE COLLECTION

Garbage collection is scheduled everyday. Personnel Assigned:

Equipments used:

- **1** Garbage Compactor
- 1 Mini Dump Truck (for garbage collection)
- **1** Back Hoe
- 1)
- Schedule of Garbage Collection in Poblacion:

Every Tuesday- Biodegradable WastesEvery Thursday- Non-Biodegradable Wastes

ENVIRONMENTAL MANAGEMENT

The Local Government Unit of Calamba together with **Department of Environment and Natural Resources** made some interventions and implement several projects and programs to address environmental degradation. With the clean and green program, the municipality keeps its environment clean and green.

Among households in hinter barangays, garbage disposal practices vary. Some are burning them and dumping in the pit. In poblacion barangays, garbage are collected by garbage truck and some of their biodegradable wastes are fed to animals.

ENVIRONMENTAL SECTOR

BARANGAY FLOOD ASSESSMENT

	Baran- gay	Flood Susceptibility Rating	Remarks
1	Bonifacio	None	
2	Bunawan	Rare	• Puroks 1 and 2 are near Bu nawan River.
			• Houses are at a distance from the river.
			 Spillway shouldering was erod- ed along bunawan-dapacan bajo road in January 2017.
3	Calaran	Common	 2houses in Purok2 and 3houses in Purok 1 are affected by floods along Langaran River.
			• 9 houses in Purok 3 are affect ed by floods from a NIA creek.
			• H o u s - es were washed out by floods d u ring Typhoon Titang on Oct. 1970.
			 Flash flood hit a quarry site and cause major losses in stocks and equipment in January 2017.
4	Dapacan Alto	Rare	 Bunawan River floods during heavy rains rendering the spillways in Puroks 1 and 2 impassable. Water rises to knee-deep on spillways.
			 Houses reportedly at a dis- tance from the river.
5	Dapacan	Rare	• Purok 2 is near Bunawan River.
	Bajo		• Puroks 4, 5 and 6 are near Dapacan Creek.
			• Spillway shouldering was erod- ed along Bunawan - Dapacan Bajo road in January 2017.
6	Don Ber- nardo Neri	None	
7	Langub	Rare	 Sheet floods with low depth (0- 0.5m) affect rice fields and sol- diers' barracks.
			• Sheet flood affected 2 hectares of rice due for harvest in January 2017.
8	Libertad	Rare	• Puroks 1 and 2 are near Buna- wan River.
			 Purok 3 is near Dioyo River.
			 Floods are rare and have low depth of 00.5m.

Source: Disaster Risk Reduction and Management Office

ENVIRONMENTAL SECTOR

BARANGAY FLOOD ASSESSMENT

	Baran- gay	Flood Suscepti- bility RaT- ing	Remarks
9	Magcami- guing	None	 Overflow of spillway along South- western - Magcamiguing road affect- ed 1 house in January 2017.
10	Mamalad	Common	 Floods with moderate turbidity are common along Mamalad Creek. Flooding affects 24 hectares of rice fields in January 2017.
11	Mauswa- gon	Rare	 Bunawan Daku River is near Puroks 1 to 7 and is prone to flooding. Water in Bunawan Gamay River only rises during prolonged periods of rain.
12	Northern Poblacion	None	
13	Salvador	Common	 Flash flood along Langaran River affected several houses in the 1970s. Livestock and crops in Purok 3 were affected by flooding.
14	San Isidro (San Isidro-San Pedro)	None	• Langaran River in Purok 1 floods but none are affected since houses are far away.
15	Siloy	Common (other puroks)	 Moderate turbidity floods affect rice field.
16	Singalat	Common	 No houses affected by flooding. Flooding affected Salintubig water system underconstruction causing major losses in materials in Novem- ber 2016.
17	Solinog	Rare	 Several houses along Langaran River were washed out and livestock drowned in Puroks 1 and 4 during Typhoon Titang on Oct. 1970. Flash floods with high turbidity are rare.
18	South- western Poblacion	None	• Overflow of spillway along South- western - Magcamiguing road affect- ed 1 house in January 2017.
19	Sulipat	Common	 Napisik Creek in Purok 6 floods duringheavy rains. Flood waters reach the levelof bridge during floods. 1 house was washed out during a flooding event in the 1970s. Several houses are situated along Napisik Creek. Flash flood reached 3 meters highat Napisik Bridge in January 2017.

ENVIRONMENTAL SECTOR

BARANGAY LANDSLIDE ASSESSMENT

The field assessment focused on both the landslide and flood susceptibilities of the barangays. In terms of landslide susceptibility, each barangay was rated low, moderate or high. The rating parameters are as follows:

High

- Presence of active and/or recent landslides
- Presence of numerous and large tension cracks
- Areas with drainages that are prone to debris damming
- Areas with numerous old landslides/escarpments
- Steep slopes
- Presence of weak/rock slope materials
- Structures (joints, beds) dipping towards the slope face
- Nearness to faults

Moderate

- Areas with indicative and/or old landslides
- Presence of small tension cracks
- Moderate slopes

Low

- Low to gently sloping No evidence of mass movement
- No evidence of mass movement

The barangays were presented with a *Landslide Threat Advisory*, when appropriate. The Advisory informs the barangays of their susceptibility to landslides and contains the corresponding recommendations particular to the barangay. In terms of flood susceptibility, the barangays were defined in terms of the depth and frequency of flooding. The result of the MGB Rapid Field Assessment is as follows:

- 1. Barangay Singalat has moderate to high landslide susceptibility.
- 2. Barangays Libertad, Mamalad and Siloy have moderate landslide susceptibility as well as parts of Barangay Singalat.
- 3. Barangays Bonifacio has low to moderate landslide susceptibility as well as parts of Barangay Siloy.
- 4. The rest of the barangays have none to low landslide susceptibility.

ENVIRONMENTAL SECTOR

CALAMBA VULNERABILITY PROFILE

Municipality of Calamba			
Barangay	Hazard	Purok	
Mamalad	Landslide	Purok 3	
Singalat	Landslide	Purok 1	
Solinog	Landslide	Purok 1-2	
Siloy	Landslide	Purok 5	
San Isidro	Landslide	Purok 3	
Sulipat	Landslide	Purok 1	
Mamalad	Flood	Purok 3	
Singalat	Flood	Purok 3	
Solinog	Flood	Purok 4	
San Isidro	Flood	Purok 1	
Sulipat	Flood	Purok 2-4	
Southwestern Poblacion	Fire	Puroks 1 and 2	
Northern Poblacion	Fire	Purok 1 and 2	
Don Bernardo A. Neri	Fire	Purok 1 - 7	
Solinog	Fire	Purok 1 and 2	
Langub	Drought	Purok 5 and 6	
Calaran	Drought	Purok 2	

Source: Disaster Risk Reduction Office

COVID-19 PANDEMIC REPORT



COVID 19 UPDATE AS OF NOVEMBER 19, 2020

Total Municipal Quarantine Facility Bed Capacity	-	33
Total Barangay Quarantine Facility Bed Capacity	-	24
Total 14 Day Quarantine Completers	-	870
Total Confirmed Cases	-	18



COVID-19 PANDEMIC REPORT

SOCIAL WELFARE

FINANCIAL BENEFICIARIES:

Social Amelioration Program (SAP 1)	- 2, 477 Families
Social Amelioration Program (SAP) Waitlisted	- 400 Families
Additional Beneficiaries	- 555 Families

FOOD PACK BENEFICIARIES:



Wave 1

- 1, 036 Households

Wave 2

- 5, 900 Households

- 1, 250 Households

National Grid Corporation Of the Philippines (NGCP)

- Department of Social Welfare **500 Beneficiaries** And Development
- Livelihood Assistance Grants **132 Beneficiaries** (LAG)

COVID-19 PANDEMIC REPORT

LOCAL GOVERNMENT UNIT

Quick Response Fund (QRF) 2019	- 1, 472, 987.59
Provincial Financial Assistance	- 2, 100, 000.00
Bayanihan Grant	- 8, 025, 984.00
Realignment Gender	- <u>1, 000, 000.00</u>
and Development (GAD)	P12, 598, 971.59



Source: Municipal Budget Office

FINANCIAL SUMMARY

Note: Data gathered is for the Calendar Year 2019.

LGU INCOME

IRA Share	Php 8	5,699,171.00
Locally-Sourced Revenues	Php 3	31,269,438.14
Other Revenues	<u>Php</u>	88, 728.74
TOTAL	Php 1	17,057,337.88

RESOURCE ALLOCATION AND UTILIZATION

Personal Services Expenditure Ratio 70.00 %
Total Expenditure Per Capita 5,091.32 %
Debt Service Ratio 29.38 %

REVENUE GENERATION

Cost-to-Collect Revenue	Php 0.12
Locally-Sourced Revenue	1,268.32
Real Property Tax Accomplishment Rate	1.60 %
Locally-Sourced Revenue To Total Income	26.71 %
Regular Revenue To Total Income	99.00 %

LOCAL CIVIL ADMINISTRATION

The municipality which consist of barangays, primarily serves as a general purpose government for the coordination and delivery of basic, regular, and direct services and effective governance of the inhabitants within its territorial jurisdiction (*Local Government Code of 1991 Title II, Chapter I,Sec 440*).

The Municipality of Calamba has a total elected, permanent, temporary, and casual/contractual personnel of **219**, in which the total estimated allocation for Personal Services for CY 2020 amounted to **P 52,802,518.60**, based on Local Budget Circular No. 164. The Local Administration is divided into two departments: the Executive Department and the Legislative Department.

Office	Duties	Contact Information
Municipal Budget Officer	Exercise general supervision and con- trol of the day-to-day activities of the municipal budget officer; Prepares form, orders, and circulars embodying instruction on budgetary and appropriations matters on the sig- nature of the Local Chief Executive; Reviews and consolidates the budget estimates of the different offices of the municipal government of barangay units under the jurisdiction of the municipali- ty; and Assist the Local Chief Executive dur- ing budget hearings conducted by the Department of Budget and Management.	Mrs. Dionisia C. Larot Mobile Number: Email Address: dioni- sia.larot@yahoo.c om.ph
Municipal Accountant	Exercise general supervision and control of the day-to-day activities of the Municipal Accountant; Takes charge of both the accounting and internal audit services of the local government unit concerned; Prepare and submit financial state- ments to the Mayor, and to the Sanggu- niang concerned; Apprise the Sangguniang and other Local Government Officials on the finan- cial condition and operation of the local government concerned; Certify to the availability of budgetary allotment to which expenditures and obligations may be properly charged; Review supporting documents before preparation of vouchers to determine completeness of requirements; Prepare statement of cash advances, liquidations, salaries, allowances, reim- bursements and remittances pertaining to the local government units; and Exercise such other powers and per- form such other duties and functions as may be provided by law or ordinances.	Mr. Clarito B. Portacion, CPA Mobile Number: Email Address: babeporti244@gm ail.com
	may be provided by law or ordinances.	Page 56

Office	Duties	Contact Information
Municipal Treasurer	Collect all taxes, licenses, fees and charges etc. accruing to the municipali- ty funds and such other collections as may be authorized by law;	24
	Disburse public funds and other en- trusted to him by law or ordinances or by competent authority, in accordance with duly authorized appropriations and upon property executed vouchers bear- ing the approval of the proper authority;	Mr. Remwel L. Jaim
	Submit to the Municipal Mayor certi- fied statement of the actual and estimat- ed income in connection with the prepa- ration of annual and supplemental budget of the municipality; and	Mobile Number: Email Address: remjaim@yahoo.c om
	Advice the Sangguniang Bayan and other municipal officials concerned on the disposition of municipal funds and on all fiscal matters.	
Municipal Planning and Develop- ment Coordina- tor	To exercise general supervision and control of the day-to-day activities of the municipal planning and development office personnel and the division, sec- tion, and officer placed under its super- vision; Conduct continuing studies, re- searches and relevant trainings neces- sary to involved plans and projects for implementations;	Engr. Virginia Y. Abelita Mobile Number:
	Integrate and coordinate all sect oral plans and studies undertaken by the different functional groups or agencies; Monitor and evaluate the implemen- tation of the different development pro-	Email Address: virgin- ia.abelita21@gma il.com
	gram, project and activities in the mu- nicipality; and Prepare comprehensive municipal plant and other development planning	
	documents.	Page 57

Office	Duties	Contact Information
Municipal Assessor	To install and maintain a real property identification and accounting system con- forming to the standard prescribed by the department of Finance; Prepare, install and maintain a system of tax mapping showing graphically all proper-	
	ty subject to assessment in the municipality and gather all necessary data concerning the same; Makes frequent physical survey to check and determine whether all real properties	Engr. Teresita <u>M. Senconiegue</u> Mobile Number:
	within the municipality are listed in the assessment rolls; and Appraises all items of real properties of current market value in accordance with law and conduct ocular inspection to deter- mine if all properties are assessed correctly.	Email Address: tere- sita.senconiegue @yahoo.com.ph
Municipal Social Welfare and Develop- ment Officer	Adopt policies to ensure effective implemen- tation of program of public and private so- cial welfare services. Promote, support and coordinate the estab- lishment, expansion and maintenance of social welfare facilities, project and services.	
0	Establish, operate, maintain or support institutional facilities, projects and services for its constituents.	<u>Mrs. Gudelia I.</u> <u>Castaños</u>
	Promote and strengthen people's organiza- tion for a self-directing and services for its constituents.	Mobile Number:
	Promote, support and coordinate networks and facilities for the identification and deliv- ery of appropriate interventions to the wel- fare of its constituents.	Email Address: mswdcalam- ba@yahoo.com
	Coordinate with other agencies and assist in the implementation of laws rules and regu- lations for the protection of the rights of the exploited, abused and disadvantage;	
	Coordinate all activities pertaining to the implementation of program and services; and	
	Exercise function and technical supervi- sion.	Page 58

Office	Duties	Contact Information
Municipal Engineer	Initiate review and recommend chang- es in policies and objectives, plans and programs, techniques, procedures and practices infrastructure development and public works in general of the local government unit of the local government unit concerned;	
	Advice the mayor, on infrastructure, public works, and other engineering matters; and	Engr. Jopson D. Baones Mobile Number:
	Administer, coordinate, supervise and control the constructions, maintenance, improvement, and repair of roads, bridg- es and other engineering and public works projects of the Local Government unit concerned	Email Address: jop- son1982@gmail.c om
Rural Health Officer	Hold appropriate joint meeting & dis- cussions; Review, analyze, approved consolidat- ed annual RHU based on program and plans; Negotiate for the RHU resources re- quirement s five appropriate bodies such as the District health Officer of the Local Government Unit Board; Call and chair regular monthly meet- ing staff planning consultation, opera- tions and review meeting; Provide in -service training to all RHU staff in all aspects; Provide feedbacks to the higher level management regarding useful innova- tions development of problems encoun- tered at the RHU level; and Develop and enforce system for man- aging logistics properly such as memo- randum receipts, proper requisition and	Dr. Rodolfo Mario C. Borbon, Jr. Mobile Number: Email Address: rhucalam- ba@gmail.com Mrs. Ailyn G. Cagaanan Public Health Nurse Mobile Number:
	issue voucher, stocks records at least twice a year ocular existence and other auditing and accounting procedures	Page 60

Office	Duties	Contact Information
Municipal Civil Registrar	Accepts all register documents and judicial decrees affecting the civil status of persons;	
	File, keep and preserve in a secure place the books required by law;	
	Transcribe and enter immediately upon receipt all registered documents and judicial decrees affecting the civil status of person in the appropriate civil registry books;	<u>Mrs. Bernardita</u> <u>S. Notarion</u>
	Transmit to the Office of the Civil Register-General, within the prescribed period, duplicate copies of registered documents required by law;	Mobile Number: Email Address: adettenotari-
	Issued certified transcripts or copies of any certificate or registered docu- ments upon payment of the prescribed fees to the treasurer;	on@gmail.com
	Receive applications for the issuance of a marriage licenses and after deter- mining that the requirements and sup- porting certificates and publication thereof for the prescribed period have been complied with, issue the license upon payment of the authorized fee to the treasurer;	
	Coordinate with the National Statis- tics Office in conducting educational campaigns for vital registration and assist in the preparation of demographic and other statistics for the local govern- ment unit concerned; and	
	Exercise such other powers and per- form such other duties and functions as may be prescribed by law and ordinanc- es	
		Page 62

Office	Duties	Contact Information
LGUCalam- ba Water System General	Ensure adequate supply of potable water to the service areas within 24 hours;	
Manager	Properly maintain the pumping wells and power generator to avoid interrup- tion of services;	
	Guarantee a clean and safe water free of bacteria and other radicals;	<u>Mr. Godfrey C.</u> <u>Atay, CPA</u>
	Immediately repair all detected and re- ported leaking to reduce non-revenue water;	Mobile Number:
	Innovate and improve distribution lines from pumping to direct customers;	Email Address: god-
	Maintain right inventory of parts and supplies for operational needs;	frey.atay@yahoo .com
	Explore a long term supply of water and design a water shed protection program;	
	Sustain a sound financial and profitable operation of the unit;	
	Accelerate collection of Accountable Receivables and maintain a reasonable AR Balances;	
	Constant review of operational variable expenses and initiate operational re- forms and process rehabilitation;	
	Maintain right inventory level of office supplies to lessen cost inventory;	
	Keep a good recording system of all transactions from billing to collection;	
	Ensure cash accountability procedures are observed.	
		Page 63

Office	Duties	Contact Information
Human Resource Manage- ment Officer	Take charge in the administration of official personnel action of all municipal officials and employees, such as leaves, promotions, retirements, change of sta- tus, performance appraisal ratings and other related personnel matters; Advise the municipal officials on person- nel policy, functions, practices, rules and regulations and problems; Determine the qualifications standards of all positions, salary grade and salary allocations that are in accordance with those prescribed by the Civil Service Commission, Department of Budget and Management and other agencies of the government concerned; Types of appointments and other sup- porting documents that will be submit- ted to the CSC; Recommend to the Mayor the conduct of training and seminars for the upgrading of personnel skills and performances; Supervise all personnel and responsible for the updating of personnel records and safekeeping of files of all officials and employees; Enters in the leave cards all vacation and sick leave of all employees; Prepares annual plantilla of personnel and personnel schedule; Interviews applicants and newly hired employees; Provides technical assistance and advis- es relative to personnel matters Provides personnel services to municipal	Ars. Rosiegen B. Managsaca HRMO Designate Mobile Number: Email Address: rosieg- en_barimbao@ya hoo.com
	employees and officials.	Page 64

Office	Duties	Contact Information
Municipal Disaster Risk Reduction Manage- ment Officer	Design, program and coordinate disaster risk reduction and management activities consistent with the National Disaster Risk Reduction and Management Council's stand- ards and guidelines; Facilitate and support risk assessment aid contingency planning activities at the municipal level; Consolidate local disaster risk information which in- cludes natural hazards, vulnerabilities and climate change risks and maintain a local risk map; Organize and conduct training, orientation and knowledge management at the municipality level; Operate a multi-hazard early warning system, linked to disaster risk reduction to provide accurate and timely advice to national or local emergency response organiza- tions and to the general public, through diverse mass media, particularly radio, landline communications and technologies or communication within the communities; Formulate and implement comprehensive and integrat- ed Local Disaster Risk Reduction Management Plan (LDRRMP) in accordance with the national, regional and provincial framework, and policies on disaster risk reduc- tion in close coordination with the Local Development Council (MDRRMC) the annual MDRRMO Plan and Budg- et, the proposed programming of the Local Disaster Risk Reduction Management Fund (LDRRMF); Conduct continuous disaster monitoring and mobilize instrumentalities and entities of the Municipal Govern- ment Civil Society Organizations (CSOs), private groups and organized volunteers, to utilize their facilities and resources for the protection and preservation of life and properties during emergencies, in accordance with existing policies and procedures; Identify assess and manage the hazards, vulnerabilities and risk that may occur in their locality; Disseminate information and raise public awareness about those hazards, vulnerabilities and risks, their na- ture, effects, early warning signs and counter- measures; Identify and implement cost-effective risk reduction measures/strategie; Maintain a database of human resource, equipment, direatories such as h	Mr. Bienvinido G. Yap, Jr. Mobile Number: Email Address: voltag- eyap@gmail.com
	Implement policies, approved plans and programs of the MDRRMC consistent with the requirements of Republic Act No. 101211.	Page 65

LIST OF DEPARTMENT HEADS

LIST OF DEPARTMENT HEADS LOCAL & NATIONAL OFFICES

Engr. Ezel T. Villanueva Hon. Antonio N. Lawas, Sr. Dr. Luisito B.Villanueva, Jr., MNSA Mrs. Beverly B. Samosa Mr. Remwel L. Jaim Mr. Clarito B. Portacion, CPA Engr. Virginia Y. Abelita Mrs. Dionisia C. Larot Mrs. Gudelia I. Castaños Dr. Rodolfo Mario C. Borbon, Jr. Mrs. Bernardita S. Notarion Engr. Teresita M. Senconiegue Engr. Jopson D. Baones Arch. Allan H. Bato Engr. Noel O. Palma Mr. Bienvenido G. Yap, Jr. Mrs. Rosiegen B. Managsaca Mr. Godfrey C. Atay, CPA Mrs. Maria Corazon T. Descallar Ms. Miguelita P. Bacang Mrs. Faith Constantino Mrs. Rhalyn J. Paglinawan PCapt. James M. Daleon Mr. Amado B. Quiza Mr. Mauricio R. Budo, Jr. Mrs. Evelyn P. Villegas SFO4 Joel R. Lapuhapo Atty. Sir Grego Y. Dumalagan Hon. Michael L. Asoc Judge Stephen Ian T. Belacho Mrs. Loida A. Intong, Ed.D.

Municipal Mayor Municipal Vice - Mayor Mun. Administrator Sangguniang Bayan Secretary Municipal Treasurer Municipal Accountant Municipal Planning and Dev't. Coordinator Municipal Budget Officer Mun. Social Welfare and Dev't. Officer Municipal Health Officer Local Civil Registrar Municipal Assessor Municipal Engineer Municipal Architect Municipal Agriculturist Municipal Disaster Risk Reduction Officer HRMO - Designate Calamba Water System Manager PESO/Tourism - Designate Municipal Market Supervisor (Designate) DILG – LG00 V DAR Chief of Police Election Officer III Postal Service Officer II **BIR Collection Agent** Bureau of Fire Protection Public Attorney RTC MCTC-Presiding Judge Public Schools District Supervisor

VISION

Municipality of Calamba is a strategic center of commercial and agri-based trading in Northern part of Misamis Occidental with empowered God-loving and well-disciplined people living in a healthy, drug-free, peaceful and disaster-resilient community with a developed eco-tourism and a well-balanced ecosystem governed by dynamic, decent and pro-active public servants.

MISSION

The Municipality of Calamba is committed to improve the quality of life of Calambahanon by:

- 1. Developing a progressive and highly competitive business opportunities:
- 2. Ensuring safety thru disaster resilient infrastructures in a well -planned built environment;
- 3. Improving public health and other accessible social services;
- 4. Ensuring a safe, sound and environment friendly community; and
- 5. Pursuing sustainable growth and development thru competent public servants.

With active participation of CSOs, NGOs, POS and private sectors and the empowered constituents of the community.

SECTORAL GOAL

1. ECONOMIC SECTOR

4.

Competiveness business atmosphere for a progressive and stable economy through agri-based products and eco-tourism development.

2 ENVIRONMENTAL DEVELOPMENT SECTOR

A well-planned and develop urban community where land and water resources are sustained.

3. SOCIO-CULTURAL SECTOR

To alleviate the living condition of the most disadvantaged/depressed constituents, thru access in enabling services and empowering people to become climate resilient community thru improved the quality of life of the people.

LOCAL GOVERNANCE AND FISCAL ADMINISTRATION

Deliver basic community services ready to ready to accept challenges, changes and response adequacy preparedness.

5. INFRASTRUCTURE DEVELOPMENT SECTOR

Life sustaining development thru a disaster proof infrastructure facilities and utilities.

BALAMBA MAR Words and Music by: Milagros J. Saceda

'Tis the beauty o'er the hill top, Midst the tall and willow palms Sinks the sun in golden light and glory, Land of all my love shall be Deck'd with shim'ring and pure, white petals, What wealth to me the balm had brought, Heavenly blessing without cost; Gently show'ring on the host Swiftly down the valleys green; Piping songs of gladness clear; Golden Orioles Hitcher's plain Bringing good will and good cheer, Oh. Calamba dear fatherland! Thy glory ever stands

REFRAIN:

Thou oh precious, hollow'd name Where beats the brave hearts warm Yonder stands a sturdy grove, 'Neath a crest in heaven above Bids us all to stand up right Heed the Lord's call to unite! Mahogany, Calachuchi, Golden Orioles Bathe a fresh in show'ring rain! Sweet Calamba dear fatherland Thy Glory ever Stands

PEOPLE BEHIND MPDG OFFICE



ENGR. VIRGINIA Y. ABELITA

Municipal Planning and Development Coordinator



Roldan M. De Villa MPDC Staff









Jodel B. Dionson

MPDC Staff

MPDC Staff

Page 68